# VALLEY FIRE AFTER ACTION REPORT

SEPTEMBER 2020







#### **TABLE OF CONTENTS**

Executive Summary	3
Sequence of Events	5
County Office of Emergency Services	10
Strengths	10
Recommendations	11
Appendices	13
Appendix A: 7-Day Fire Potential Index (FPI) Outlook, 9/5/2020	13
Appendix B: Alert & Warning Campaigns	16
Appendix C: Proclamation of Existence of a County-Wide Local Emergency	38

This report includes commentary on components of the regional response but is not intended as a comprehensive analysis for all responding agencies. This report focuses on the response of the County of San Diego Office of Emergency Services with recognition that other responding agencies will conduct their own after-action planning process.

#### **EXECUTIVE SUMMARY**

On the morning of September 4, 2020, the National Weather Service (NWS) issued an Excessive Heat Warning for San Diego County deserts, valleys, mountains, and coastal areas. The NWS forecasted record breaking heat and warned of elevated fire danger due to dry brush and low humidity. On the morning of September 5, 2020, NWS then issued a Red Flag Warning due to strong gusty winds predicted to reach 40 mph.

During the early afternoon hours of September 5, the Valley Fire ignited in the area of Carveacre Road and Japatul Road, southeast of Alpine, in the Cleveland National Forest. This fast-moving fire quickly consumed dry, combustible vegetation to reach a critical rate of spread. The County Office of Emergency Services' (OES) Staff Duty Officer (SDO) was monitoring radio transmissions which prompted a call to the CAL FIRE Duty Chief to verify the severity of the fire. The Duty Chief reported that the fire was in the U.S. Forest Service's (USFS) area of responsibility, but CAL FIRE and USFS would be in a Unified Command.

During the afternoon of September 5, the first Evacuation Orders were issued prompting County OES to activate the Operational Area Emergency Operations Center (OA EOC) at a Level III (lowest) to centralize emergency response coordination. The EOC activation level transitioned to a Level II by mid-day September 6. Staff from various County departments, including OES, Public Safety Group, County Communications Office, Animal Services, and the Sheriff's Department Emergency Planning Detail (EPD) quickly mobilized in the EOC, both physically and virtually. Liaisons from several partner organizations were also activated, including 2-1-1 San Diego, American Red Cross (ARC), and the California Governor's Office of Emergency Services. A local emergency was proclaimed the evening of September 6.

By the evening of September 10, the forward rate of spread had stopped at 17,665 acres (acreage has since been downgraded to 16,390 acres burned) with a containment level of 35%. The EOC activation level was reduced to Level III. The EOC was deactivated the afternoon of September 11. The fire was reported 100% contained on September 24.

In total, 24 homes, 31 accessory structures, 6 RVs, and 5 commercial structures were destroyed.

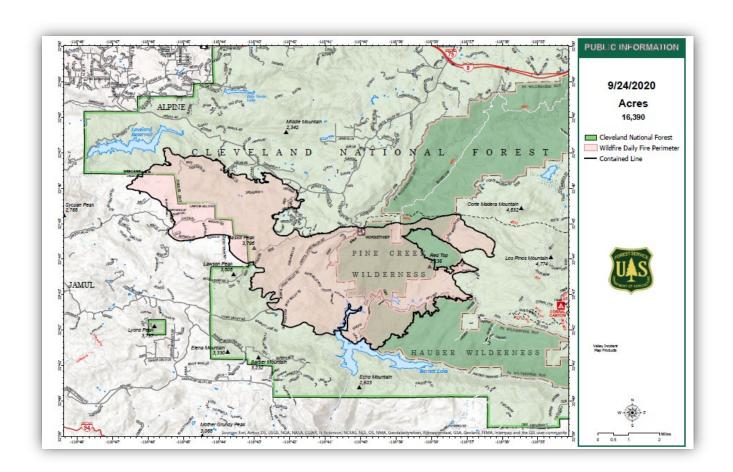


During the incident, 8 Wireless Emergency Alerts (WEAs) and 13 AlertSanDiego campaigns were sent. Approximately 12,405 residents were impacted by Evacuation Orders and Warnings.

The ARC opened and operated three Temporary Evacuation Points (TEPs), with assistance from Community Emergency Response Teams (CERT) and County Public Health Services. The ARC also provided temporary non-congregate lodging to 399 people in 150 rooms across 9 hotels. The non-congregate hotel operation was closed on September 21.

In order to support people affected by the Valley Fire, the County's Animal Services Department opened three large animal shelters and one small animal shelter for displaced animal populations.

To assist residents who were impacted by the Valley Fire, the County opened and operated a Local Assistance Center (LAC) from September 12-14. On October 16, a Presidential Major Disaster Declaration was issued for California Wildfires. The Valley Fire was included in this declaration, which made available both Public Assistance and Individual Assistance programs. The Federal Emergency Management Agency (FEMA) operated a Mobile Registration Intake Center from October 29-31 to determine residents' eligibility for Individual Assistance.



#### **SEQUENCE OF EVENTS**

Events are according to Pacific Daylight Time (PDT) and may reflect the actual time of the event or the time an event was reported.

#### FRIDAY, SEPTEMBER 4, 2020

1000 The NWS issued an Excessive Heat Warning for San Diego County deserts, mountains, valleys, and coasts.

SATURE	AY, SEPTEMBER 5, 2020
1000	The NWS issued a Red Flag Warning for all of San Diego County.
1416	The Cleveland National Forest and CAL FIRE report a vegetation fire in the Japatul Valley area, southeast of Alpine; rapid rate of spread with structures threatened.
1539	USFS report the number of acres burned to be $300-400$ . "Multiple air and ground resources are on scene and en route."
1539	The County's Animal Services Department began receiving animals from evacuation areas at the Bonita Shelter and began deploying Emergency Response Team (ERT) staff to assist with animal evacuations.
1542	San Diego County Sheriff's Department WEA #1: Instructs residents who live in the area of the fire to shelter-in-place if they are unable to evacuate.
1545	San Diego County Sheriff's Department AlertSanDiego Campaign #1: Issued a shelter-in-place order for residents in the vicinity of the Japatul Road and Carveacre Road intersection.
1620	CAL FIRE Incident Update: 500 acres burned; Unified Command with the USFS.
1626	San Diego County Sheriff's Department AlertSanDiego Campaign #2: Issued an Evacuation Warning for the area north of Skyline Truck Road and west of Japatul Road prompting residents to evacuate to Temporary Evacuation Points (TEPs) at Steele Canyon High School (Spring Valley) or Joan MacQueen Middle School (Alpine).
1636	San Diego County Sheriff's Department WEA #2: Instructed residents who live in the area of the fire to shelter-in-place if they are unable to evacuate.
1651	San Diego County Sheriff's Department AlertSanDiego Campaign #3: Issued an Evacuation Order in the Carveacre Road area west to Lawson Valley Road.
1658	CAL FIRE Incident Update: 1,000 acres burned.
1705	San Diego County Sheriff's Department AlertSanDiego Campaign #4: Issued an Evacuation Warning for the Lawson Valley area.
1730	County OES deployed an Agency Representative to the Incident Command Post (ICP).
1752	CAL FIRE Incident Update: 1,500 acres burned.
1856	The Operational Area (OA) EOC was activated at a Level III (lowest level).
2309	San Diego County Sheriff's Department AlertSanDiego Campaign #5: Issued an Evacuation Warning in the Lawson Valley area.

#### SUNDAY, SEPTEMBER 6, 2020

O351 San Diego County Sheriff's Department AlertSanDiego Campaign #6: Issued an Evacuation Order for the area west of the Japatul Road and Lyons Valley Road intersection.

MacQueen Middle School was closed and directed residents under Evacuation Order to go to that Steele Canyon High School.  1223 San Diego County Sheriff's Department AlertSanDiego Campaign #7: Issued an Evacuation Order the area along Lyons Valley Road southwest of the Japatul Road and Lyons Valley Road intersect County of San Diego identifies two pet friendly hotels with immediate availability and provides of contact information to the American Red Cross.  1237 San Diego County Sheriff's Department WEA #3: Issued an Evacuation Order for the Lyons Valley and Japatul Road intersection to Honey Springs Road.  1300 ARC reported that the U.S. Grant Hotel (San Diego) would be used to lodge evacuated residents. reserved 10 rooms, 3 were filled the previous evening. Hotel was not pet friendly.  1339 San Diego County Sheriff's Department announced the TEP at Joan MacQueen Middle School reopened.  1403 San Diego County Sheriff's Department WEA #4: Issued an Evacuation Order for the Barrett Lake area.  1506 San Diego County Sheriff's Department AlertSanDiego Campaign #8: Issued an Evacuation Order the Barrett Lake area.  1513 San Diego County Sheriff's Department AlertSanDiego Campaign #9: Issued an Evacuation Order the Barrett Lake area.  1513 San Diego County Sheriff's Department WEA #5: Issued an Evacuation Order for Lyons Vall Barrett Lake, and Barber Mountain Road north to Horsethief Canyon Road.  1533 San Diego County Sheriff's Department AlertSanDiego Campaign #10: Issued an Evacuation Waller San Diego County Sheriff's Department AlertSanDiego Campaign #10: Issued an Evacuation Waller San Diego County Sheriff's Department AlertSanDiego Campaign #11: Issued an Evacuation Waller San Diego County Sheriff's Department AlertSanDiego Campaign #11: Issued an Evacuation Waller San Diego County Sheriff's Department AlertSanDiego Campaign #11: Issued an Evacuation Waller San Diego Proclaimed a local emergency.  1548 CAL FIRE Incident Update: 5,350 acres burned, 1% contained, 11 single residences destroyed, and ther minor str		
<ul> <li>MacQueen Middle School was closed and directed residents under Evacuation Order to go to that Steele Canyon High School.</li> <li>1223 San Diego County Sheriff's Department AlertSanDiego Campaign #7: Issued an Evacuation Order the area along Lyons Valley Road southwest of the Japatul Road and Lyons Valley Road intersect County of San Diego identifies two pet friendly hotels with immediate availability and provides of contact information to the American Red Cross.</li> <li>1237 San Diego County Sheriff's Department WEA #3: Issued an Evacuation Order for the Lyons Valley and Japatul Road intersection to Honey Springs Road.</li> <li>1300 ARC reported that the U.S. Grant Hotel (San Diego) would be used to lodge evacuated residents. reserved 10 rooms, 3 were filled the previous evening. Hotel was not pet friendly.</li> <li>1339 San Diego County Sheriff's Department announced the TEP at Joan MacQueen Middle Schoo reopened.</li> <li>1403 San Diego County Sheriff's Department WEA #4: Issued an Evacuation Order for the Barrett Lake area.</li> <li>1506 San Diego County Sheriff's Department AlertSanDiego Campaign #8: Issued an Evacuation Order the Barrett Lake area.</li> <li>1513 San Diego County Sheriff's Department WEA #5: Issued an Evacuation Order for Lyons Vall Barrett Lake, and Barber Mountain Road north to Horsethief Canyon Road.</li> <li>1533 San Diego County Sheriff's Department AlertSanDiego Campaign #10: Issued an Evacuation Wain SR94/Marron Valley Road and Lyons Valley Road areas out to Morena Reservoir.</li> <li>1548 CAL FIRE Incident Update: 5,350 acres burned, 1% contained.</li> <li>1626 San Diego County Sheriff's Department AlertSanDiego Campaign #11: Issued an Evacuation Wanear Lyons Valley Road east toward Barrett Lake.</li> <li>1700 County of San Diego proclaimed a local emergency.</li> <li>1801 CAL FIRE Incident Update: 9,850 acres burned, 1% contained, 11 single residences destroyed, an other minor structures destroyed.</li> <li>1802 County of San Diego Behavioral Services (BHS) deployed to t</li></ul>	0850	CAL FIRE Incident Update: 4,000 acres burned, 0% contained, and 10 structures destroyed.
the area along Lyons Valley Road southwest of the Japatul Road and Lyons Valley Road intersect  1228 County of San Diego identifies two pet friendly hotels with immediate availability and provides of contact information to the American Red Cross.  1237 San Diego County Sheriff's Department WEA #3: Issued an Evacuation Order for the Lyons Valley and Japatul Road intersection to Honey Springs Road.  1300 ARC reported that the U.S. Grant Hotel (San Diego) would be used to lodge evacuated residents. reserved 10 rooms, 3 were filled the previous evening. Hotel was not pet friendly.  1339 San Diego County Sheriff's Department announced the TEP at Joan MacQueen Middle Schoo reopened.  1403 San Diego County Sheriff's Department WEA #4: Issued an Evacuation Order for the Barrett Lake as an Diego County Sheriff's Department AlertSanDiego Campaign #8: Issued an Evacuation Order the Barrett Lake area.  1506 San Diego County Sheriff's Department AlertSanDiego Campaign #9: Issued an Evacuation Order the Barrett Lake area.  1513 San Diego County Sheriff's Department WEA #5: Issued an Evacuation Order for Lyons Valle Barrett Lake, and Barber Mountain Road north to Horsethief Canyon Road.  1533 San Diego County Sheriff's Department AlertSanDiego Campaign #10: Issued an Evacuation Wain SR94/Marron Valley Road and Lyons Valley Road areas out to Morena Reservoir.  1548 CAL FIRE Incident Update: 5,350 acres burned, 1% contained.  1626 San Diego County Sheriff's Department AlertSanDiego Campaign #11: Issued an Evacuation Wanear Lyons Valley Road east toward Barrett Lake.  1700 County of San Diego proclaimed a local emergency.  1801 CAL FIRE Incident Update: 9,850 acres burned, 1% contained, 11 single residences destroyed, an other minor structures destroyed.  1802 CAL FIRE Incident Update: 9,850 acres burned, 1% contained, 11 single residences destroyed, an other minor structures destroyed.  1803 County of San Diego Behavioral Services (BHS) deployed to the Steele Canyon High School Tep. No behavioral health needs identified.  1804	0958	To consolidate resources, the San Diego County Sheriff's Department announced the TEP at Joan MacQueen Middle School was closed and directed residents under Evacuation Order to go to the TEP at Steele Canyon High School.
of contact information to the American Red Cross.  1237 San Diego County Sheriff's Department WEA #3: Issued an Evacuation Order for the Lyons Valley and Japatul Road intersection to Honey Springs Road.  1300 ARC reported that the U.S. Grant Hotel (San Diego) would be used to lodge evacuated residents. reserved 10 rooms, 3 were filled the previous evening. Hotel was not pet friendly.  1339 San Diego County Sheriff's Department announced the TEP at Joan MacQueen Middle Schoo reopened.  1403 San Diego County Sheriff's Department WEA #4: Issued an Evacuation Order for the Barrett Lake  1413 San Diego County Sheriff's Department AlertSanDiego Campaign #8: Issued an Evacuation Order the Barrett Lake area.  1506 San Diego County Sheriff's Department AlertSanDiego Campaign #9: Issued an Evacuation Order the Barrett Lake area.  1513 San Diego County Sheriff's Department WEA #5: Issued an Evacuation Order for Lyons Valle Barrett Lake, and Barber Mountain Road north to Horsethief Canyon Road.  1533 San Diego County Sheriff's Department AlertSanDiego Campaign #10: Issued an Evacuation Wain SR94/Marron Valley Road and Lyons Valley Road areas out to Morena Reservoir.  1548 CAL FIRE Incident Update: 5,350 acres burned, 1% contained.  1626 San Diego County Sheriff's Department AlertSanDiego Campaign #11: Issued an Evacuation Wanear Lyons Valley Road east toward Barrett Lake.  1700 County of San Diego proclaimed a local emergency.  1801 CAL FIRE Incident Update: 9,850 acres burned, 1% contained, 11 single residences destroyed, an other minor structures destroyed.  1802 CAL FIRE Incident Update: 9,850 acres burned, 1% contained, 11 single residences destroyed, and other minor structures destroyed.  1803 County of San Diego Behavioral Services (BHS) deployed to the Steele Canyon High School Tassess behavioral health needs. BHS conducted verbal discussion with clinical staff at Joan MacQuinted Middle School TEP. No behavioral health needs identified.  1800 ARC reported non-congregate lodging numbers: 50 clients, 20 rooms, 3 hotel	1223	San Diego County Sheriff's Department AlertSanDiego Campaign #7: Issued an Evacuation Order for the area along Lyons Valley Road southwest of the Japatul Road and Lyons Valley Road intersection.
<ul> <li>and Japatul Road intersection to Honey Springs Road.</li> <li>1300 ARC reported that the U.S. Grant Hotel (San Diego) would be used to lodge evacuated residents. reserved 10 rooms, 3 were filled the previous evening. Hotel was not pet friendly.</li> <li>1339 San Diego County Sheriff's Department announced the TEP at Joan MacQueen Middle Schoo reopened.</li> <li>1403 San Diego County Sheriff's Department WEA #4: Issued an Evacuation Order for the Barrett Lake 1413 San Diego County Sheriff's Department AlertSanDiego Campaign #8: Issued an Evacuation Order the Barrett Lake area.</li> <li>1506 San Diego County Sheriff's Department AlertSanDiego Campaign #9: Issued an Evacuation Order the Barrett Lake area.</li> <li>1513 San Diego County Sheriff's Department WEA #5: Issued an Evacuation Order for Lyons Vall Barrett Lake, and Barber Mountain Road north to Horsethief Canyon Road.</li> <li>1533 San Diego County Sheriff's Department AlertSanDiego Campaign #10: Issued an Evacuation Wain SR94/Marron Valley Road and Lyons Valley Road areas out to Morena Reservoir.</li> <li>1548 CAL FIRE Incident Update: 5,350 acres burned, 1% contained.</li> <li>1626 San Diego County Sheriff's Department AlertSanDiego Campaign #11: Issued an Evacuation Wanear Lyons Valley Road east toward Barrett Lake.</li> <li>1700 County of San Diego proclaimed a local emergency.</li> <li>1831 CAL FIRE Incident Update: 9,850 acres burned, 1% contained, 11 single residences destroyed, an other minor structures destroyed.</li> <li>1830 County of San Diego Behavioral Services (BHS) deployed to the Steele Canyon High School T assess behavioral health needs. BHS conducted verbal discussion with clinical staff at Joan MacQ Middle School TEP. No behavioral health needs identified.</li> <li>1900 ARC reported non-congregate lodging numbers: 50 clients, 20 rooms, 3 hotels.</li> </ul>	1228	County of San Diego identifies two pet friendly hotels with immediate availability and provides point of contact information to the American Red Cross.
reserved 10 rooms, 3 were filled the previous evening. Hotel was not pet friendly.  1339 San Diego County Sheriff's Department announced the TEP at Joan MacQueen Middle School reopened.  1403 San Diego County Sheriff's Department WEA #4: Issued an Evacuation Order for the Barrett Lake  1413 San Diego County Sheriff's Department AlertSanDiego Campaign #8: Issued an Evacuation Order the Barrett Lake area.  1506 San Diego County Sheriff's Department AlertSanDiego Campaign #9: Issued an Evacuation Order the Barrett Lake area.  1513 San Diego County Sheriff's Department WEA #5: Issued an Evacuation Order for Lyons Valle Barrett Lake, and Barber Mountain Road north to Horsethief Canyon Road.  1533 San Diego County Sheriff's Department AlertSanDiego Campaign #10: Issued an Evacuation Wain SR94/Marron Valley Road and Lyons Valley Road areas out to Morena Reservoir.  1548 CAL FIRE Incident Update: 5,350 acres burned, 1% contained.  1626 San Diego County Sheriff's Department AlertSanDiego Campaign #11: Issued an Evacuation Wanear Lyons Valley Road east toward Barrett Lake.  1700 County of San Diego proclaimed a local emergency.  1801 CAL FIRE Incident Update: 9,850 acres burned, 1% contained, 11 single residences destroyed, and other minor structures destroyed.  1830 County of San Diego Behavioral Services (BHS) deployed to the Steele Canyon High School Tassess behavioral health needs. BHS conducted verbal discussion with clinical staff at Joan MacQue Middle School TEP. No behavioral health needs identified.  1900 ARC reported non-congregate lodging numbers: 50 clients, 20 rooms, 3 hotels.	1237	San Diego County Sheriff's Department WEA #3: Issued an Evacuation Order for the Lyons Valley Road and Japatul Road intersection to Honey Springs Road.
reopened.  1403 San Diego County Sheriff's Department WEA #4: Issued an Evacuation Order for the Barrett Lake  1413 San Diego County Sheriff's Department AlertSanDiego Campaign #8: Issued an Evacuation Order  1506 San Diego County Sheriff's Department AlertSanDiego Campaign #9: Issued an Evacuation Order  1507 the Barrett Lake area.  1508 San Diego County Sheriff's Department WEA #5: Issued an Evacuation Order for Lyons Valle  1509 Barrett Lake, and Barber Mountain Road north to Horsethief Canyon Road.  1509 San Diego County Sheriff's Department AlertSanDiego Campaign #10: Issued an Evacuation Wain SR94/Marron Valley Road and Lyons Valley Road areas out to Morena Reservoir.  1508 CAL FIRE Incident Update: 5,350 acres burned, 1% contained.  1609 San Diego County Sheriff's Department AlertSanDiego Campaign #11: Issued an Evacuation Wanear Lyons Valley Road east toward Barrett Lake.  1700 County of San Diego proclaimed a local emergency.  1801 CAL FIRE Incident Update: 9,850 acres burned, 1% contained, 11 single residences destroyed, and other minor structures destroyed.  1801 County of San Diego Behavioral Services (BHS) deployed to the Steele Canyon High School T assess behavioral health needs. BHS conducted verbal discussion with clinical staff at Joan MacQ Middle School TEP. No behavioral health needs identified.  1800 ARC reported non-congregate lodging numbers: 50 clients, 20 rooms, 3 hotels.	1300	ARC reported that the U.S. Grant Hotel (San Diego) would be used to lodge evacuated residents. They reserved 10 rooms, 3 were filled the previous evening. Hotel was not pet friendly.
<ul> <li>San Diego County Sheriff's Department AlertSanDiego Campaign #8: Issued an Evacuation Order the Barrett Lake area.</li> <li>San Diego County Sheriff's Department AlertSanDiego Campaign #9: Issued an Evacuation Order the Barrett Lake area.</li> <li>San Diego County Sheriff's Department WEA #5: Issued an Evacuation Order for Lyons Vall Barrett Lake, and Barber Mountain Road north to Horsethief Canyon Road.</li> <li>San Diego County Sheriff's Department AlertSanDiego Campaign #10: Issued an Evacuation Wain SR94/Marron Valley Road and Lyons Valley Road areas out to Morena Reservoir.</li> <li>CAL FIRE Incident Update: 5,350 acres burned, 1% contained.</li> <li>San Diego County Sheriff's Department AlertSanDiego Campaign #11: Issued an Evacuation Wanear Lyons Valley Road east toward Barrett Lake.</li> <li>County of San Diego proclaimed a local emergency.</li> <li>CAL FIRE Incident Update: 9,850 acres burned, 1% contained, 11 single residences destroyed, an other minor structures destroyed.</li> <li>County of San Diego Behavioral Services (BHS) deployed to the Steele Canyon High School T assess behavioral health needs. BHS conducted verbal discussion with clinical staff at Joan MacQ Middle School TEP. No behavioral health needs identified.</li> <li>ARC reported non-congregate lodging numbers: 50 clients, 20 rooms, 3 hotels.</li> </ul>	1339	San Diego County Sheriff's Department announced the TEP at Joan MacQueen Middle School was reopened.
the Barrett Lake area.  1506 San Diego County Sheriff's Department AlertSanDiego Campaign #9: Issued an Evacuation Order the Barrett Lake area.  1513 San Diego County Sheriff's Department WEA #5: Issued an Evacuation Order for Lyons Valla Barrett Lake, and Barber Mountain Road north to Horsethief Canyon Road.  1533 San Diego County Sheriff's Department AlertSanDiego Campaign #10: Issued an Evacuation Wain SR94/Marron Valley Road and Lyons Valley Road areas out to Morena Reservoir.  1548 CAL FIRE Incident Update: 5,350 acres burned, 1% contained.  1626 San Diego County Sheriff's Department AlertSanDiego Campaign #11: Issued an Evacuation Wanear Lyons Valley Road east toward Barrett Lake.  1700 County of San Diego proclaimed a local emergency.  1801 CAL FIRE Incident Update: 9,850 acres burned, 1% contained, 11 single residences destroyed, and other minor structures destroyed.  1830 County of San Diego Behavioral Services (BHS) deployed to the Steele Canyon High School T assess behavioral health needs. BHS conducted verbal discussion with clinical staff at Joan MacQ Middle School TEP. No behavioral health needs identified.  1900 ARC reported non-congregate lodging numbers: 50 clients, 20 rooms, 3 hotels.	1403	San Diego County Sheriff's Department WEA #4: Issued an Evacuation Order for the Barrett Lake area.
the Barrett Lake area.  1513 San Diego County Sheriff's Department WEA #5: Issued an Evacuation Order for Lyons Valla Barrett Lake, and Barber Mountain Road north to Horsethief Canyon Road.  1533 San Diego County Sheriff's Department AlertSanDiego Campaign #10: Issued an Evacuation Wain SR94/Marron Valley Road and Lyons Valley Road areas out to Morena Reservoir.  1548 CAL FIRE Incident Update: 5,350 acres burned, 1% contained.  1626 San Diego County Sheriff's Department AlertSanDiego Campaign #11: Issued an Evacuation Wanear Lyons Valley Road east toward Barrett Lake.  1700 County of San Diego proclaimed a local emergency.  1801 CAL FIRE Incident Update: 9,850 acres burned, 1% contained, 11 single residences destroyed, and other minor structures destroyed.  1830 County of San Diego Behavioral Services (BHS) deployed to the Steele Canyon High School Tassess behavioral health needs. BHS conducted verbal discussion with clinical staff at Joan MacQuinted Middle School TEP. No behavioral health needs identified.  1900 ARC reported non-congregate lodging numbers: 50 clients, 20 rooms, 3 hotels.	1413	San Diego County Sheriff's Department AlertSanDiego Campaign #8: Issued an Evacuation Order for the Barrett Lake area.
Barrett Lake, and Barber Mountain Road north to Horsethief Canyon Road.  1533 San Diego County Sheriff's Department AlertSanDiego Campaign #10: Issued an Evacuation Wain SR94/Marron Valley Road and Lyons Valley Road areas out to Morena Reservoir.  1548 CAL FIRE Incident Update: 5,350 acres burned, 1% contained.  1626 San Diego County Sheriff's Department AlertSanDiego Campaign #11: Issued an Evacuation Wanear Lyons Valley Road east toward Barrett Lake.  1700 County of San Diego proclaimed a local emergency.  1801 CAL FIRE Incident Update: 9,850 acres burned, 1% contained, 11 single residences destroyed, and other minor structures destroyed.  1830 County of San Diego Behavioral Services (BHS) deployed to the Steele Canyon High School Tassess behavioral health needs. BHS conducted verbal discussion with clinical staff at Joan MacQ Middle School TEP. No behavioral health needs identified.  1900 ARC reported non-congregate lodging numbers: 50 clients, 20 rooms, 3 hotels.	1506	San Diego County Sheriff's Department AlertSanDiego Campaign #9: Issued an Evacuation Order for the Barrett Lake area.
<ul> <li>in SR94/Marron Valley Road and Lyons Valley Road areas out to Morena Reservoir.</li> <li>1548 CAL FIRE Incident Update: 5,350 acres burned, 1% contained.</li> <li>1626 San Diego County Sheriff's Department AlertSanDiego Campaign #11: Issued an Evacuation Wanear Lyons Valley Road east toward Barrett Lake.</li> <li>1700 County of San Diego proclaimed a local emergency.</li> <li>1801 CAL FIRE Incident Update: 9,850 acres burned, 1% contained, 11 single residences destroyed, and other minor structures destroyed.</li> <li>1830 County of San Diego Behavioral Services (BHS) deployed to the Steele Canyon High School T assess behavioral health needs. BHS conducted verbal discussion with clinical staff at Joan MacQ Middle School TEP. No behavioral health needs identified.</li> <li>1900 ARC reported non-congregate lodging numbers: 50 clients, 20 rooms, 3 hotels.</li> </ul>	1513	San Diego County Sheriff's Department WEA #5: Issued an Evacuation Order for Lyons Valley to Barrett Lake, and Barber Mountain Road north to Horsethief Canyon Road.
<ul> <li>San Diego County Sheriff's Department AlertSanDiego Campaign #11: Issued an Evacuation Wanear Lyons Valley Road east toward Barrett Lake.</li> <li>County of San Diego proclaimed a local emergency.</li> <li>CAL FIRE Incident Update: 9,850 acres burned, 1% contained, 11 single residences destroyed, and other minor structures destroyed.</li> <li>County of San Diego Behavioral Services (BHS) deployed to the Steele Canyon High School Trassess behavioral health needs. BHS conducted verbal discussion with clinical staff at Joan MacQ Middle School TEP. No behavioral health needs identified.</li> <li>ARC reported non-congregate lodging numbers: 50 clients, 20 rooms, 3 hotels.</li> </ul>	1533	San Diego County Sheriff's Department AlertSanDiego Campaign #10: Issued an Evacuation Warning in SR94/Marron Valley Road and Lyons Valley Road areas out to Morena Reservoir.
near Lyons Valley Road east toward Barrett Lake.  1700 County of San Diego proclaimed a local emergency.  1801 CAL FIRE Incident Update: 9,850 acres burned, 1% contained, 11 single residences destroyed, and other minor structures destroyed.  1830 County of San Diego Behavioral Services (BHS) deployed to the Steele Canyon High School T assess behavioral health needs. BHS conducted verbal discussion with clinical staff at Joan MacQ Middle School TEP. No behavioral health needs identified.  1900 ARC reported non-congregate lodging numbers: 50 clients, 20 rooms, 3 hotels.	1548	CAL FIRE Incident Update: 5,350 acres burned, 1% contained.
<ul> <li>1801 CAL FIRE Incident Update: 9,850 acres burned, 1% contained, 11 single residences destroyed, an other minor structures destroyed.</li> <li>1830 County of San Diego Behavioral Services (BHS) deployed to the Steele Canyon High School T assess behavioral health needs. BHS conducted verbal discussion with clinical staff at Joan MacQ Middle School TEP. No behavioral health needs identified.</li> <li>1900 ARC reported non-congregate lodging numbers: 50 clients, 20 rooms, 3 hotels.</li> </ul>	1626	San Diego County Sheriff's Department AlertSanDiego Campaign #11: Issued an Evacuation Warning near Lyons Valley Road east toward Barrett Lake.
other minor structures destroyed.  1830 County of San Diego Behavioral Services (BHS) deployed to the Steele Canyon High School T assess behavioral health needs. BHS conducted verbal discussion with clinical staff at Joan MacQ Middle School TEP. No behavioral health needs identified.  1900 ARC reported non-congregate lodging numbers: 50 clients, 20 rooms, 3 hotels.	1700	County of San Diego proclaimed a local emergency.
assess behavioral health needs. BHS conducted verbal discussion with clinical staff at Joan MacQ Middle School TEP. No behavioral health needs identified.  1900 ARC reported non-congregate lodging numbers: 50 clients, 20 rooms, 3 hotels.	1801	CAL FIRE Incident Update: 9,850 acres burned, 1% contained, 11 single residences destroyed, and 25 other minor structures destroyed.
	1830	County of San Diego Behavioral Services (BHS) deployed to the Steele Canyon High School TEP to assess behavioral health needs. BHS conducted verbal discussion with clinical staff at Joan MacQueen Middle School TEP. No behavioral health needs identified.
2203 The OA EOC increased activation level to a Level II (medium level).	1900	ARC reported non-congregate lodging numbers: 50 clients, 20 rooms, 3 hotels.
	2203	The OA EOC increased activation level to a Level II (medium level).

MONDAY, SEPTEMBER 7, 2020	
0558	CAL FIRE Incident Update: 10,258 acres burned, 1% containment, 11 single residences destroyed, and
	25 other minor structures destroyed.
0658	ARC reported non-congregate lodging numbers: 127 clients, 44 rooms, 3 hotels.
1042	San Diego County Sheriff's Department AlertSanDiego Campaign #12: Issued an Evacuation Order in
	the area west and northwest of Lake Morena County Park.
1103	San Diego County Sheriff's Department WEA #6: Issued an Evacuation Order for the Corral
	Canyon/Bobcat Meadows area. This WEA was cancelled at 1119.
1238	CAL FIRE Incident Update: 10,258 acres burned, 1% contained, 0 structures damaged, 11 habitable
	structures destroyed, and 25 outbuildings destroyed.

1421	San Diego County Fire CERT, East County CERT, and City of San Diego CERT deployed to TEPs to assist the American Red Cross.
1431	San Diego County Sheriff's Department WEA #7: Issued an Evacuation Order for the Madera Ranch area.
1442	San Diego County Sheriff's Department AlertSanDiego Campaign #13: Issued an Evacuation Order for the Madera Ranch area.
1457	The San Diego Foundation activated the San Diego Regional Disaster Fund to directly assist the survivors of the Valley Fire with recovery and rebuilding efforts.
1644	County Animal Services Department reported the Bonita Animal Shelter at capacity for large animals. An additional shelter for large animals was opened at Iron Oak Canyon Ranch (Spring Valley).
1700	The USFS temporarily closed all Southern California National Forests, including the Cleveland National Forest.
1800	ARC reported non-congregate lodging numbers: 219 clients, 78 rooms, 5 hotels.
1828	CAL FIRE Incident Update: 17,345 acres burned, 3% contained, 0 structures damaged, 11 habitable structures destroyed, and 25 outbuildings destroyed.

TUESDA	Y, SEPTEMBER 8, 2020
0429	The Valley Fire Incident Command Post (ICP) moved from Sycuan Casino to Los Coches Creek Middle
	School (El Cajon).
0905	ARC reported non-congregate lodging numbers: 252 clients, 90 rooms, 5 hotels.
1200	The NWS issued a Red Flag Warning which went into effect 9/8 at 12:00 p.m. through 9/9 at 8:00 p.m.
1700	The ICP closed the TEP at Joan MacQueen Middle School and opened a TEP at El Capitan High School
	(Lakeside). The TEP at Steele Canyon High School remained open.
1741	County Animal Services Department opened a large animal shelter at the Lakeside Rodeo Grounds.
1806	County OES sends an Emergency Alert System (EAS) message to alert residents of the upcoming Red
	Flag Warning. The message was not aired by local television stations.
1836	County of San Diego Office of Emergency Services WEA #1: A Red Flag Warning is in effect until 8 p.m.
	Wednesday 9-9-20 with anticipated winds reaching 45 MPH overnight in the mountains and valleys.
	Any fires that develop will spread rapidly with extreme fire behavior, threatening life and property.
	Be prepared to evacuate if needed.
2109	CAL FIRE Incident Update: 17,565 acres burned, 11% contained, 9 structures damaged, 20 habitable
	structures destroyed, and 25 outbuildings destroyed.

WEDNE	WEDNESDAY, SEPTEMBER 9, 2020	
0530	ARC reported non-congregate lodging numbers: 332 clients, 116 rooms, and 8 hotels.	
0700	CAL FIRE Incident Update: 17,565 acres burned, 11% containment, 20 single residences destroyed, 3	
	nonresidential commercial properties destroyed, and 17 other minor structures destroyed.	
0800	Valley Fire Recovery Hotline and e-mail inbox went live to the public in English and Spanish. The	
	hotline was staffed from 8:00 a.m. to 5:00 p.m. through September 13. The Recovery email inbox was	
	staffed between 8:00 a.m. and 5:00 p.m. through September 13.	
1200	ARC reported non-congregate lodging numbers: 362 clients, 129 rooms, 9 hotels.	
1838	CAL FIRE announced reduction of Evacuation Orders to warnings for: Corte Madera Ranch, Barrett	
	Dam, all areas accessible from Lawson Valley Road to the east with the exception of Forest Park Road,	

	and the north side of Japatul Road between Sycuan Truck Trail and Hidden Glen Road. All other
	Evacuation Orders remained in effect.
1900	ARC reported non-congregate lodging numbers: 371 clients, 141 rooms, 8 hotels.
1923	CAL FIRE Incident Update: 17,665 acres burned, 27% containment, 20 habitable structures
	destroyed, 11 structures damaged, and 25 other minor structures destroyed.

THURSE	AY, SEPTEMBER 10, 2020
0700	CAL FIRE Incident Update: 17,665 acres burned, 32% containment, 30 habitable structures
-	destroyed, 11 structures damaged, and 29 other minor structures destroyed.
1324	The County announced that a Local Assistance Center (LAC) will be opened to help residents affected
	by the Valley Fire from September 12-14.
1403	County Animal Services announced the closure of the Lakeside Rodeo Grounds large animal shelter.
	The Bonita Shelter remained open for large and small animal evacuations.
1800	CAL FIRE Incident Update: 17,665 acres burned, 35% containment, 30 habitable structures
	destroyed, 11 structures damaged, 31 other minor structures destroyed.
1813	CAL FIRE announced the closure of El Capitan High School TEP. The Steele Canyon High School TEP
	remained open.
1800	CAL FIRE announced the reduction of Evacuation Orders to Evacuation Warnings for: Carveacre Road
	Area, Lyons Valley Road east to Barrett Lake Road, Japatul Valley, and Hidden Glen.

FRIDAY	, SEPTEMBER 11, 2020
0800	CAL FIRE Incident Update: 17,665 acres burned, 39% containment, 30 habitable structures destroyed, 11 structures damaged, 31 other minor structures destroyed.
1200	CAL FIRE announced all Evacuation Orders, Evacuation Warnings, and road closures affected by the Valley Fire were lifted.
1200	The Steele Canyon High School TEP closed.
1300	The OA EOC deactivated and returned to Staff Duty Officer status.
1800	CAL FIRE Incident Update: 17,665 acres burned, 55% containment, 30 habitable structures destroyed, 11 structures damaged, and 31 other minor structures destroyed.

SATURDAY, SEPTEMBER 12, 2020	
0700	CAL FIRE Incident Update: 17,665 acres burned, 69% containment, 30 habitable structures destroyed,
	11 structures damaged, and 31 other minor structures destroyed.
1000	The County of San Diego opened a LAC at the Rancho San Diego Library for residents impacted by the
	Valley Fire. Hours of operation: 10:00 a.m. to 6:00 p.m. (93 visitors and 27 partner agencies).
1800	CAL FIRE Incident Update: 17,665 acres burned, 79% containment, 30 habitable structures destroyed,
	11 structures damaged, and 31 other minor structures destroyed.

#### SUNDAY, SEPTEMBER 13, 2020

O700 CAL FIRE Incident Update: 17,665 acres burned, 79% containment, 30 habitable structures destroyed, 11 structures damaged, and 31 other minor structures destroyed.

1000	LAC opened from 10:00 a.m. to 6:00 p.m. (37 visitors and 23 partner agencies).
1745	CAL FIRE Incident Update: 17,665 acres burned, 87% containment, 30 habitable structures destroyed,
	11 structures damaged, and 31 other minor structures destroyed.

MONDA	MONDAY, SEPTEMBER 14, 2020					
0651	CAL FIRE Incident Update: 17,665 acres burned, 87% containment, 30 habitable structures destroyed, 11 structures damaged, and 31 other minor structures destroyed.					
0700	CAL FIRE turned over Unified Command to the USFS.					
1100	LAC opened from 11:00 a.m. to 7:00 p.m. 53 visitors and 24 partner agencies.					

#### TUESDAY, SEPTEMBER 15, 2020

No new updates.

#### WEDNESDAY, SEPTEMBER 16, 2020

0851 Cleveland National Forest Incident Update: 17,665 acres burned, 90% containment.

#### SEPTEMBER 17 - 23, 2020

No new updates.

#### THURSDAY, SEPTEMBER 24, 2020

1809 Cleveland National Forest Incident Update: 16,390 acres burned (acres burned was downgraded by 975 acres), 100% containment.

#### COUNTY OFFICE OF EMERGENCY SERVICES (OES)

The Operational Area Emergency Operations Center (OA EOC) was activated at a Level III (lowest) on September 5, 2020 at 6:56 p.m. to centralize emergency response coordination. A Level III EOC activation is used for small to moderate events and includes minimal staffing of EOC positions. On September 6, 2020 at 10:03 p.m., the OA EOC activation level was increased to a Level II.

Upon activation, more than 70 people from internal departments and external partner agencies reported to the OA EOC, both physically and virtually, to support response operations. Staff from various County departments, including OES, Public Safety Group Executive Office, County Communications Office, Sheriff's Department Emergency Planning Detail (EPD), and Public Health Services quickly mobilized in the EOC. Liaisons from several partner organizations were also assigned to the EOC, including personnel from 2-1-1 San Diego, American Red Cross, California Governor's Office of Emergency Services, and San Diego Gas & Electric.

The OA EOC was deactivated on September 11, 2020 at 1:00 p.m. and returned to Staff Duty Officer status. Many County departments, including Planning & Development Services, Department of Public Works, Department of Environmental Health, and Agriculture Weights and Measures continued to coordinate disaster recovery efforts from off-site locations. Many of these departments participated in the planning for the execution of a Local Assistance Center.

#### **SUMMARY OF STRENGTHS**

Below is a summary of key response related strengths identified by the County Office of Emergency Services:

- ✓ Technology partners deployed resources quickly in support of the operation (Quartic, Perspecta)
- Timely transition to Recovery (Operational Period 3) enabled the planning team to quickly establish a recovery hotline and open a Local Assistance Center (LAC) within 24-hours of all Evacuation Orders and Warnings being lifted
- Proactive engagement with Public Health Services ahead of the Red Flag Warning resulted in 24/7 nurse staffing at all Temporary Evacuation Points (TEPs) to conduct health screenings
  - Strong, proactive communication and coordination between internal departments and external agencies both ahead of and during the incident (including County Animal Services, American Red Cross, 2-1-1 San Diego, County Communications Office, Community Emergency Response Teams (CERT), SDG&E, etc.)
- ✓ Early deployment of Agency Representative to the Incident Command Post (ICP)
- ✓ Strong collaborative effort in the EOC to share responsibilities/tasks/activities
- Proactive deployment of Agency Representative to the Temporary Evacuation Points was beneficial and provided real time updates on TEP status
- Strong relationship with CAL FIRE resulted in OES quickly receiving Damage Inspection (DINS) data service reports
- ✓ New comprehensive Situation Status Report Template easy to read
- ✓ Seamlessly executed the new financial donations contract for the first time with The San Diego Foundation

#### **RECOMMENDATIONS**

Below is a summary of response-related areas for improvement identified by the County Office of Emergency Services. Each area of improvement contains recommended actions, a responsible party, and a target date for completion.

	Area of Improvement	Recommendation	Responsible Party	Completion Date
1	Slow activation of some personnel, external liaisons, and agency representatives in the EOC resulted in communication challenges between agencies	Identify which EOC positions can be filled virtually versus in-person	Julie Jeakle	December 30, 2020
2	Challenges identifying qualified personnel to operate Recovery Hotline	Coordinate with HR to pre-identify appropriate qualifications and draft a general position description	Dustin Ivers	March 30, 2021
3	Recovery hotline scripts and email inbox responses were created just-in-time	Develop universal Recovery hotline scripts and recovery email response templates	Dustin Ivers	March 30, 2021
4	Improve Recovery website	Coordinate with CTO to develop a solution that OES can easily manage	Dustin Ivers	March 30, 2021
5	Limited staff identified to support recovery functions after the EOC deactivated	Create priority actions checklist for transition to recovery	Dustin Ivers	March 30, 2021
6	Limitations of alert and warning software can sometimes require initiating more than one alert and warning campaign to reach the intended audience	Research/compare alert and warning software programs to identify those that can maximize the number of residents reached in each call campaign	Dan Vasquez	March 30, 2021
		Update/develop EOC Section and Position specific trainings	Julie Jeakle	June 30, 2021
7	OES staff pulled away from critical tasks to assist other EOC responders with duties	Develop EOC responder training requirements	Julie Jeakle	June 30, 2021
		Update/develop EOC position specific tools, resources, and templates	Julie Jeakle	June 30, 2021
8	The geographic distance between staff in the EOC and staff in the GIS room presented a challenge during a fast-moving event	Re-evaluate EOC seating chart to identify opportunity for enhancements	Julie Jeakle	March 30, 2021
9	Lack of redundancy among certain subject matter experts in the EOC	Identify areas in need of staff redundancy and develop plan to cross train staff	Julie Jeakle	March 30, 2021
10	County OES and CAL FIRE both activated contracts with 2-1-1 San Diego for similar, redundant	Coordinate with CAL FIRE to discuss the contracts and create plan for	Julie Jeakle	March 30, 2021

	services which caused confusion amongst agencies	activating these contracts in the future		
11	GIS Team was inundated during initial response and a fire perimeter map was not expediently produced	Update GIS training to improve GIS and OES familiarity with the National Interagency Fire Center (NIFC) National Incident Feature Services	Michael Robles	June 30, 2021
	EOC notification and activation	Update EOC responder notification and activation processes	Stephen Rea	March 30, 2021
12	lists were not used which caused some confusion among personnel who were not asked to respond	Update EOC notification and activation templates	Dan Vasquez	June 30, 2021
		Train EOC responders on new notification and activation process	Stephen Rea/ Dan Vasquez	June 30, 2021
13	Improve consistency of information posted to SDCountyEmergency.com and Twitter	Create guide to aid personnel responsible for posting public information during an activation	Candace Hadley	June 30, 2021
14	Sent "preparedness" Wireless Emergency Alert (WEA) without identified use case under emergency conditions	Develop SOP to determine use of WEA "preparedness" messaging under emergency conditions	Stephen Rea/ Dan Vasquez	June 30, 2021
15	Deployed Agency Representative to TEPs without a clearly defined role	Develop checklist for Agency Representative to use when deployed to a TEP	Nick Thomlison	March 30, 2021
16	Received conflicting information regarding supply needs at TEPs	Create TEP supplies list	Nick Thomlison	March 30, 2021

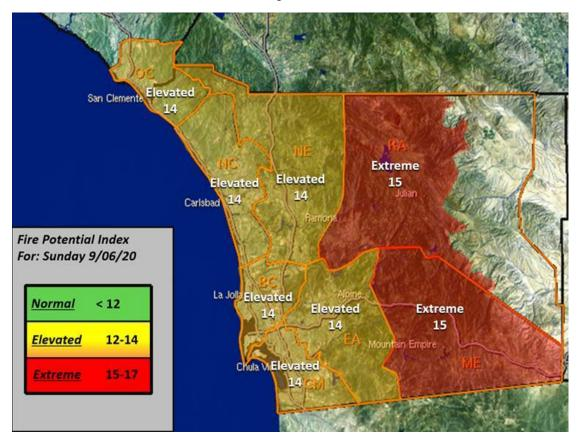
#### APPENDIX A: WEATHER CONDITIONS

### 7-Day Fire Potential Index (FPI) Outlook Issued 9/5/20 \*\*\*RFW for SD Valleys & Mtns through Sun\*\*\*

#### **Executive Summary:**

- The FPI will be Extreme for mountain districts today and Sun and for all inland districts Wed/Thu
- Significant heat event for the entire western U.S. this weekend
  - An RFW will be in effect for the SD County Valleys & Mtns through 6 PM Sun
  - An Excessive Heat Warning will be in effect through Mon evening for all areas
  - Widespread 100+ degree temperatures, including for some coastal communities
  - o Lows may not drop below 90 degrees for some foothill/valley communities tonight
  - o Breezy east winds with widespread low humidity through Sun
  - o The Santa Ana Wildfire Threat Index is rated Marginal today and Sun
- Moderate Santa Ana winds possible Tue night Thu
  - o Current indications show a peak in strength Wed with weak to moderate winds Thu
  - The SAWTI is currently rated Moderate for Wed and Marginal for Thu
- The FPI will be Elevated in all coastal districts for the next seven days

#### Fire Potential Index for Sunday 9/06/20:



#### **Seven Day FPI Outlook:**

	Sat	Sun	Mon	Tue	Wed	Thu	Fri	Sat
	9/05	9/06	9/07	9/08	9/09	9/10	9/11	9/12
ME	Extreme	Extreme	Elevated	Elevated	Extreme	Extreme	Elevated	Elevated
	15	15 🗀	14	14	15	15	14	14
RA	Extreme	Extreme	Elevated	Elevated	Extreme	Extreme	Elevated	Elevated
	15 🗀	15	14	14	15	15	14	14
EA	Elevated	Elevated	Elevated	Elevated	Extreme	Extreme	Elevated	Elevated
	14	14	14	14	15	15	14	14
NE	Elevated	Elevated	Elevated	Elevated	Extreme	Extreme	Elevated	Elevated
	14	14	14	14	15	15	14	14
ОС	Elevated							
	14	14	13	13	14	14	14	13
NC	Elevated							
	13	14	12	12	13	14	14	12
ВС	Elevated							
	13	14	12	12	13	14	14	12
СМ	Elevated							
	13	14	12	12	13	14	14	12

Normal	Elevated	Extreme	RFW
< 12	12-14	15-17	

**FPI Discussion:** Significant heat will continue region-wide this weekend. Weak offshore flow with gusts of 25-35 mph has brought humidities into the single digits/teens, while early afternoon temperatures are soaring into the 100+ degree range. Combined with fully cured grasses, near-critical live fuel moistures, and significant drying of the fine, dead fuels, any ignition that occurs this weekend can be expected to burn readily across the landscape. As a result, the FPI will remain in Extreme for the mountain districts through tomorrow Sunday, while the heat and low humidity, but lack of significant wind, will Elevate the FPI for all coastal areas.

Winds will turn back onshore Monday and become fairly gusty across the mountain ridges and desert slopes late Monday afternoon. Thereafter, Santa Ana winds are expected to develop late Tuesday night into Wednesday. This currently looks like a moderate strength event that peaks on Wednesday and continues Thursday. Without much recovery in moisture between this weekend and the setup of the Santa Ana event, fuels will remain critically dry, leaving the region susceptible to ignitions. As a result, the FPI will return to Extreme for all inland districts on Wednesday and Thursday. Though winds are forecast to subside Thursday evening, residual heat and low humidity will maintain an Elevated FPI rating for all areas into early next weekend.



#### Santa Ana Wildfire Threat Index for San Diego County:

Sat	Sun	Mon	Tue	Wed	Thu
9/05	9/06	9/07	9/08	9/09	9/10
Marginal	Marginal	No Rating	No Rating	Moderate	Marginal

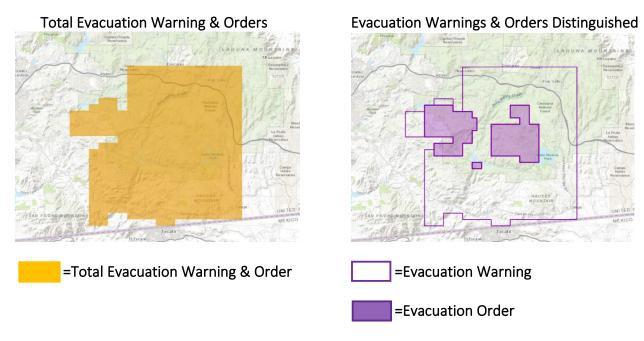
No-Rating	Marginal	Moderate	High	Extreme
Santa Ana winds are not expected or will not contribute to significant fire activity.	Upon ignition, fires may grow rapidly.	Upon ignition, fires will grow rapidly and will be difficult to control.	Upon ignition, fires will grow very rapidly and will be very difficult to control.	Upon ignition, fires will have extreme growth and will be uncontrollable.

MATERIALS AND INFORMATION ARE PROVIDED "AS IS" WITHOUT WARRANTY OF ANY KIND, EITHER EXPRESS OR IMPLIED, INCLUDING BUT NOT LIMITED TO THE IMPLIED WARRANTIES OF MERCHANTABILITY OR FITNESS FOR A PARTICULAR PURPOSE. IN NO EVENT WILL SAN DIEGO GAS & ELECTRIC COMPANY BE LIABLE TO ANY PARTY FOR ANY DIRECT, INDIRECT, SPECIAL OR CONSEQUENTIAL DAMAGES FOR ANY USE OF THE MATERIALS OR INFORMATION PROVIDED HEREIN, INCLUDING, WITHOUT LIMITATION, ANY CLAIMS OR DEMANDS FOR LOST PROFITS OR BUSINESS INTERRUPTION, EVEN IF ADVISED OF THE POSSIBILITY OF SUCH DAMAGES.

#### APPENDIX B: ALERT & WARNING CAMPAIGNS

AlertSanDiego is the regional emergency mass notification system, which includes listed and unlisted landline telephones, registered cell phone, and registered email addresses. During the Valley Fire incident, an additional 37,075 residents registered their cell phones and email addresses to receive emergency notifications. Over 643,590 residents have registered since AlertSanDiego was launched in 2007.

#### Valley Fire AlertSanDiego Notification Area – San Diego County Sheriff



#### Valley Fire AlertSanDiego Evacuation Campaign Totals – San Diego County Sheriff

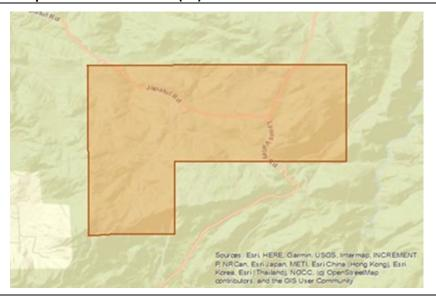
_	Nighttime Population*	Daytime Population*	Housing Units*	Businesses*
Total	11,508	10,206	4,570	262

<sup>\*</sup>Data gathered using Esri Community Analyst (Community Profile and Business Summary Reports) reflecting values from the following variables: 2020 Total Population (Nighttime) (Esri), 2020 Daytime Population (Esri), 2020 Total Housing Units (Esri), and 2020 Total (SIC01-99) Businesses. Esri provides 2020 estimates where 2020 counts are not available by using data from a variety of sources including U.S. Census data, when applicable.

#### Valley Fire AlertSanDiego Evacuation Campaigns – San Diego County Sheriff's Department

### Campaign 1 Shelter-In-Place 5 September 2020 3:54 PM (PT)

Selected Contacts	147
Successfully Reached	120
<ul> <li>Percentage</li> </ul>	81%
Accessible Contacts	8
Successfully Reached	8
<ul> <li>Percentage</li> </ul>	100%



#### **Audio Text:**

This is the San Diego County Sheriff's Department with an emergency evacuation message on 09/05/20 at 3:45 pm. There is a fire near Carveacre Rd/Japatul Rd in the Alpine area. Emergency responders are addressing the situation. A shelter in place order has been issued for your area. If you live in the area and you are unable to evacuate due to the fire blocking the road you should shelter in place. If you need emergency assistance in evacuation, call 9-1-1. If you need additional information, visit <a href="www.sdcountyemergency.com">www.sdcountyemergency.com</a> or call the San Diego Sheriff's Department non-emergency line at 858-565-5200.

#### **SMS Text:**

San Diego County Sheriff's Department with an emergency evacuation message on 09/05/20 at 3:45 pm. There is a fire near Carveacre Rd/Japatul Rd in Alpine area. If you are unable to evacuate due to the fire blocking the road you should shelter in place. If you are in immediate danger call 9-1-1.

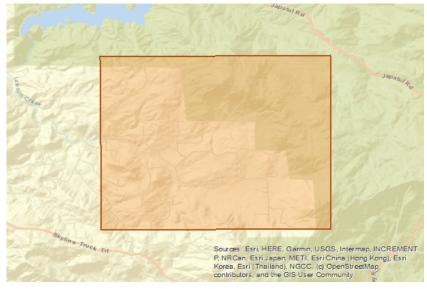
#### **Email Text:**

This is the San Diego County Sheriff's Department with an emergency evacuation message on 09/05/20 at 3:45 pm. There is a fire near Carveacre Rd/Japatul Rd in the Alpine area. Emergency responders are addressing the situation.

A shelter in place order has been issued for your area. If you live in the area and you are unable to evacuate due to the fire blocking the road you should shelter in place. If you need emergency assistance in evacuation, call 9-1-1. If you need additional information, visit <a href="www.sdcountyemergency.com">www.sdcountyemergency.com</a> or call the San Diego Sheriff's Department non-emergency line at 858-565-5200.

### Campaign 2 Evacuation Warning 5 September 2020 4:26 PM (PT)

Selected Contacts	292
Successfully Reached	259
<ul> <li>Percentage</li> </ul>	88%
Accessible Contacts	2
Successfully Reached	2
Percentage	100%



#### **Audio Text:**

This is the San Diego County Sheriff's Department with an emergency evacuation message on 9/5/20 at 4:20pm. There is a wildland fire in the area of Carveacre Rd near Japatul Rd. Emergency responders are currently addressing the situation. An evacuation warning has been issued for your area. An evacuation warning means that evacuations are currently voluntary, however everyone should be prepared to evacuate if an evacuation order is issued. If you need emergency assistance with evacuation, call 9-1-1. If you need additional information, visit <a href="https://www.sdcountyemergency.com">www.sdcountyemergency.com</a> or call the San Diego Sheriff's Department non-emergency line at 858-565-5200.

#### SMS Text:

SD Sheriff's is issuing an evacuation warning in your area due to wildland fire approaching from the area of Carveacre Rd near Japatul Rd, be prepared to evacuate to the southwest toward Skyline Truck Trail

#### **Email Text:**

EVACUATION WARNING FROM THE SAN DIEGO SHERIFF'S DEPARTMENT:

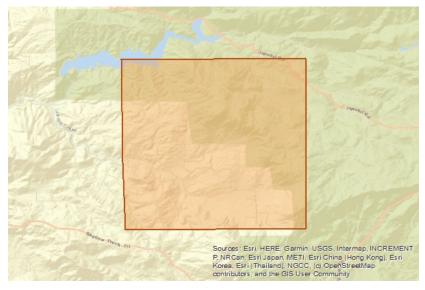
This is the San Diego County Sheriff's Department with an emergency evacuation message on 9/5/20 at 4:20pm. There is a wildland fire in the area of Carveacre Rd near Japatul Rd. Emergency responders are currently addressing the situation.

An evacuation warning has been issued for your area. An evacuation warning means that evacuations are currently voluntary, however everyone should be prepared to evacuate if an evacuation order is issued.

If you need emergency assistance with evacuation, call 9-1-1. If you need additional information, visit <a href="https://www.sdcountyemergency.com">www.sdcountyemergency.com</a> or call the San Diego Sheriff's Department non-emergency line at 858-565-5200.

### Campaign 3 Evacuation Order 5 September 2020 4:51 PM (PT)

Selected Contacts	304
Successfully Reached	267
<ul> <li>Percentage</li> </ul>	87%
Accessible Contacts	2
Successfully Reached	2
<ul> <li>Percentage</li> </ul>	100%



#### **Audio Text:**

This is the San Diego County Sheriff's Department with an emergency evacuation message on 9/5/20 at 4:45pm. There is a wildland fire in the area of Carveacre Rd moving west toward Lawson Valley Rd. Emergency responders are addressing the situation. An evacuation order has been issued for your area. An evacuation order means that persons in the affected area need to evacuate to a safe location to ensure their safety. All residents can evacuate to Steel Canyon High School or Joan McQueen Middle School, whichever is more easily accessible. If you need emergency assistance in evacuation, call 9-1-1. If you need additional information, visit <a href="www.sdcountyemergency.com">www.sdcountyemergency.com</a> or call the San Diego Sheriff's Department non-emergency line at 858-565-5200.

#### SMS Text:

SD Sheriff's is issuing an evacuation order in the Carveacre Rd area west to Lawson Valley Rd due to wildland fire, evacuate to Joan McQueen Mid School or Steele Canyon High School, more at alertsd.org

#### **Email Text:**

EVACUATION ORDER FROM THE SAN DIEGO SHERIFF'S DEPARTMENT:

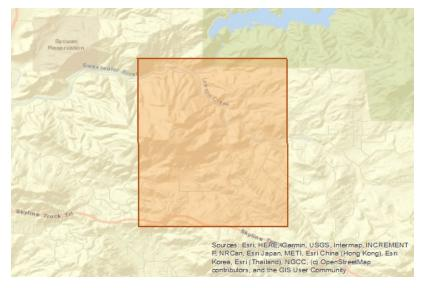
This is the San Diego County Sheriff's Department with an emergency evacuation message on 9/5/20 at 4:45pm. There is a wildland fire in the area of Carveacre Rd moving west toward Lawson Valley Rd. Emergency responders are addressing the situation.

An evacuation order has been issued for your area. An evacuation order means that persons in the affected area need to evacuate to a safe location to ensure their safety. All residents can evacuate to Steel Canyon High School or Joan McQueen Middle School, whichever is more easily accessible. If you need emergency assistance in evacuation, call 9-1-1. If you need additional information, visit <a href="https://www.sdcountyemergency.com">www.sdcountyemergency.com</a> or call the San Diego Sheriff's Department non-emergency line at 858-565-5200.

If you need emergency assistance with evacuation, call 9-1-1. If you need additional information, visit <a href="https://www.sdcountyemergency.com">www.sdcountyemergency.com</a> or call the San Diego Sheriff's Department non-emergency line at 858-565-5200.

### Campaign 4 Evacuation Warning 5 September 2020 5:04 PM (PT)

Selected Contacts	194
Successfully Reached	181
<ul> <li>Percentage</li> </ul>	93%
Accessible Contacts	3
Successfully Reached	3
<ul> <li>Percentage</li> </ul>	100%



#### **Audio Text:**

This is the San Diego County Sheriff's Department with an emergency evacuation message on 9/5/20 at 5:00pm. There is a wildland fire in the area of Carveacre Rd moving west toward Lawson Valley Rd. Emergency responders are currently addressing the situation. An evacuation warning has been issued for your area. An evacuation warning means that evacuations are currently voluntary, however everyone should be prepared to evacuate if an evacuation order is issued. Residents who choose to evacuate can go to Steele Canyon High School. If you need emergency assistance with evacuation, call 9-1-1. If you need additional information, visit <a href="https://www.sdcountyemergency.com">www.sdcountyemergency.com</a> or call the San Diego Sheriff's Department non-emergency line at 858-565-5200.

#### SMS Text:

SD Sheriff's is issuing an evacuation warning in the Lawson Valley area due to wildland fire, evacuation point is Steele Canyon High School, more at alertsd.org

#### **Email Text:**

EVACUATION WARNING FROM THE SAN DIEGO SHERIFF'S DEPARTMENT:

This is the San Diego County Sheriff's Department with an emergency evacuation message on 9/5/20 at 5:00pm. There is a wildland fire in the area of Carveacre Rd moving west toward Lawson Valley Rd. Emergency responders are currently addressing the situation.

An evacuation warning has been issued for your area. An evacuation warning means that evacuations are currently voluntary, however everyone should be prepared to evacuate if an evacuation order is issued.

Residents who choose to evacuate can go to Steele Canyon High School. If you need emergency assistance with evacuation, call 9-1-1. If you need additional information, visit <a href="https://www.sdcountyemergency.com">www.sdcountyemergency.com</a> or call the San Diego Sheriff's Department non-emergency line at 858-565-5200.

### Campaign 5 Evacuation Warning 5 September 2020 11:09 PM (PT)

Selected Contacts	28
Successfully Reached	27
<ul> <li>Percentage</li> </ul>	96%
Accessible Contacts	0
Successfully Reached	0
Percentage	NA



#### **Audio Text:**

This is the San Diego County Sheriff's Department with an emergency evacuation message on 9/5/20 at 11:00pm. There is a wildland fire in the area of Carveacre Rd moving west toward Lawson Valley Rd. Emergency responders are currently addressing the situation. An evacuation warning has been issued for your area. An evacuation warning means that evacuations are currently voluntary, however everyone should be prepared to evacuate if an evacuation order is issued. Residents who choose to evacuate can go to Steele Canyon High School or Joan MacQueen Middle School. If you need emergency assistance with evacuation, call 9-1-1. If you need additional information, visit <a href="www.sdcountyemergency.com">www.sdcountyemergency.com</a> or call the San Diego Sheriff's Department non-emergency line at 858-565-5200.

#### SMS Text:

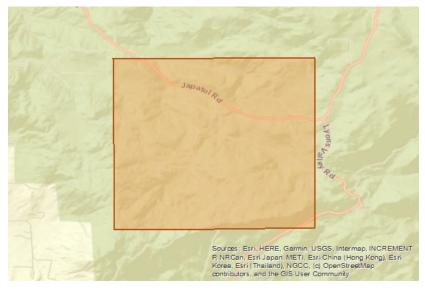
SD Sheriff's is issuing an evacuation warning in the Lawson Valley area due to wildland fire, evacuation point is Steele Canyon High School or Joan MacQueen Middle School, more at alertsd.org

#### **Email Text:**

This is the San Diego County Sheriff's Department with an emergency evacuation message on 9/5/20 at 11:00pm. There is a wildland fire in the area of Carveacre Rd moving west toward Lawson Valley Rd. Emergency responders are currently addressing the situation. An evacuation warning has been issued for your area. An evacuation warning means that evacuations are currently voluntary, however everyone should be prepared to evacuate if an evacuation order is issued. Residents who choose to evacuate can go to Steele Canyon High School or Joan MacQueen Middle School. If you need emergency assistance with evacuation, call 9-1-1. If you need additional information, visit <a href="www.sdcountyemergency.com">www.sdcountyemergency.com</a> or call the San Diego Sheriff's Department non-emergency line at 858-565-5200.

### Campaign 6 Evacuation Order 6 September 2020 3:51 AM (PT)

Selected Contacts	174
Successfully Reached	140
<ul> <li>Percentage</li> </ul>	80%
Accessible Contacts	7
Successfully Reached	7
<ul> <li>Percentage</li> </ul>	100%



#### **Audio Text:**

This is the San Diego County Sheriff's Department with an emergency evacuation message on Sunday September 6, 2020 at 3:45 am. There is a fire that is spreading to your area. Emergency responders are addressing the situation. An evacuation order has been issued for your area. An evacuation order means that persons in the affected area need to evacuate to a safe location to ensure their safety. All residents can evacuate to Joan McQueen Middle School at 2001 Tavern Road. or Steele Canyon High School at 2440 Campo Road. If you need emergency assistance in evacuation, call 9-1-1. If you need additional information, visit <a href="https://www.sdcountyemergency.com">www.sdcountyemergency.com</a> or call the San Diego Sheriff's Department non-emergency line at 858-565-5200.

#### **SMS Text:**

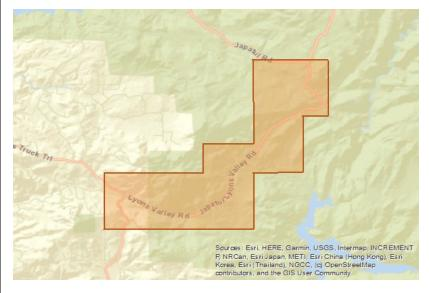
SD Sheriff's issuing an evacuation ORDER in your area due to a fire. Evac location is Joan McQueen Middle School or Steele Canyon High School. If you need assistance with evacs please call 911.

#### **Email Text:**

This is the San Diego County Sheriff's Department with an emergency evacuation message on Sunday September 6, 2020 at 3:45 am. There is a fire that is spreading to your area. Emergency responders are addressing the situation. An evacuation order has been issued for your area. An evacuation order means that persons in the affected area need to evacuate to a safe location to ensure their safety. All residents can evacuate to Joan McQueen Middle School at 2001 Tavern Road. or Steele Canyon High School at 2440 Campo Road. If you need emergency assistance in evacuation, call 9-1-1. If you need additional information, visit <a href="https://www.sdcountyemergency.com">www.sdcountyemergency.com</a> or call the San Diego Sheriff's Department non-emergency line at 858-565-5200.

### Campaign 7 Evacuation Order 6 September 2020 12:23 PM (PT)

Selected Contacts	164
Successfully Reached	135
<ul> <li>Percentage</li> </ul>	82%
Accessible Contacts	7
Successfully Reached	7
Percentage	100%



#### **Audio Text:**

This is the San Diego County Sheriff's Department with an emergency evacuation message on 09/06/20 at 12:15 pm. There is a fire in your area. Emergency responders are addressing the situation. An evacuation order has been issued for your area. An evacuation order means that persons in the affected area need to evacuate to a safe location to ensure their safety. All residents can evacuate to Steele Canyon High School. If you need emergency assistance in evacuation, call 9-1-1. If you need additional information, visit <a href="www.sdcountyemergency.com">www.sdcountyemergency.com</a> or call the San Diego Sheriff's Department non-emergency line at 858-565-5200.

#### SMS Text:

SD Sheriff's is issuing an evacuation order in this are due to a fire, evacuation point is Steele Canyon High School, <a href="https://www.sdcountyemergency.com">www.sdcountyemergency.com</a> for more information.

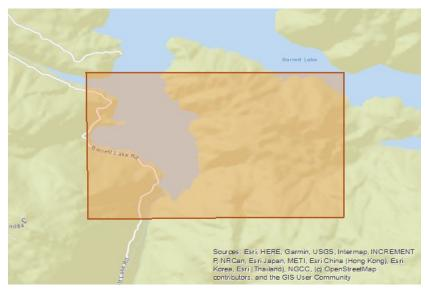
#### **Email Text:**

This is the San Diego County Sheriff's Department with an emergency evacuation message on 09/06/20 at 12:15 pm. There is a fire in your area. Emergency responders are addressing the situation.

An evacuation order has been issued for your area. An evacuation order means that persons in the affected area need to evacuate to a safe location to ensure their safety. All residents can evacuate to Steele Canyon High School. If you need emergency assistance in evacuation, call 9-1-1. If you need additional information, visit <a href="https://www.sdcountyemergency.com">www.sdcountyemergency.com</a> or call the San Diego Sheriff's Department non-emergency line at 858-565-5200.

### Campaign 8 Evacuation Order 6 September 2020 2:13 PM (PT)

Selected Contacts	9
Successfully Reached	9
<ul> <li>Percentage</li> </ul>	100%
Accessible Contacts	0
Successfully Reached	0
Percentage	NA



#### **Audio Text:**

This is the San Diego County Sheriff's Department with an emergency evacuation message on 9/6/2020 at 2:05pm. There is a wildfire in the area of Lyons Valley Rd between Japatul Rd and Honey Springs Rd. Emergency responders are addressing the situation. An evacuation order has been issued for your area. An evacuation order means that persons in the affected area need to evacuate to a safe location to ensure their safety. All residents can evacuate to Steele Canyon High School. If you need emergency assistance in evacuation, call 9-1-1. If you need additional information, visit www.sdcountyemergency.com or call the San Diego Sheriff's Department non-emergency line at 858-565-5200.

#### SMS Text:

SD Sheriff's is issuing an evacuation order in Barrett Lake Area due to wildfire, evacuation shelter at Steel Canyon High School, safest route is south toward State Route 94

#### **Email Text:**

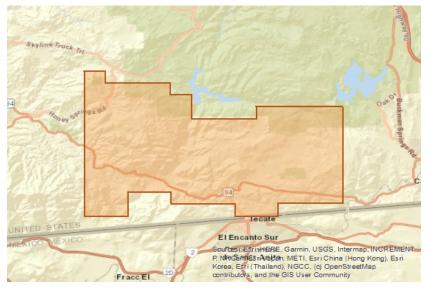
EVACUATION ORDER FROM THE SAN DIEGO SHERIFF'S DEPARTMENT:

This is the San Diego County Sheriff's Department with an emergency evacuation message on 9/6/2020 at 2:05pm. There is a wildfire in the area of Lyons Valley Rd between Japatul Rd and Honey Springs Rd. Emergency responders are addressing the situation.

An evacuation order has been issued for your area. An evacuation order means that persons in the affected area need to evacuate to a safe location to ensure their safety. All residents can evacuate to Steele Canyon High School. If you need emergency assistance in evacuation, call 9-1-1. If you need additional information, visit <a href="https://www.sdcountyemergency.com">www.sdcountyemergency.com</a> or call the San Diego Sheriff's Department non-emergency line at 858-565-5200.

### Campaign 9 Evacuation Warning 6 September 2020 3:06 PM (PT)

Selected Contacts	1,095
Successfully Reached	834
Percentage	76%
Accessible Contacts	28
Successfully Reached	27
Percentage	96%



#### **Audio Text:**

This is the San Diego County Sheriff's Department with an emergency evacuation message on 09/06/2020 at 2:45 pm. There is a fire in the Lyons Valley area. Emergency responders are currently addressing the situation. An evacuation warning has been issued for your area. An evacuation warning means that evacuations are currently voluntary, however everyone should be prepared to evacuate if an evacuation order is issued. Residents who choose to evacuate can go to Steele Canyon High School or Joann McQueen Middle School. If you need emergency assistance with evacuation, call 9-1-1. If you need additional information, visit <a href="https://www.sdcountyemergency.com">www.sdcountyemergency.com</a> or call the San Diego Sheriff's Department non-emergency line at 858-565-5200.

#### SMS Text:

SD Sheriff's is issuing an evacuation warning in SR94/Marron Valley Rd and Lyons Valley Rd areas out to Morena Reservoir due to a fire, Evacuation centers are Steele Canyon HS or Joann McQueen Middle School. <a href="www.sdcountyemergency.com">www.sdcountyemergency.com</a> for more information.

#### **Email Text:**

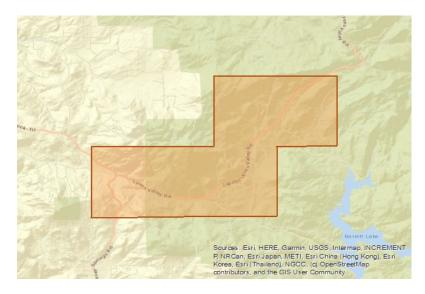
This is the San Diego County Sheriff's Department with an emergency evacuation message on 09/06/2020 at 2:45 pm. There is a fire in the Lyons Valley area. Emergency responders are currently addressing the situation.

An evacuation warning has been issued for your area. An evacuation warning means that evacuations are currently voluntary, however everyone should be prepared to evacuate if an evacuation order is issued.

Residents who choose to evacuate can go to Steele Canyon High School or Joann McQueen Middle School. If you need emergency assistance with evacuation, call 9-1-1. If you need additional information, visit <a href="https://www.sdcountyemergency.com">www.sdcountyemergency.com</a> or call the San Diego Sheriff's Department non-emergency line at 858-565-5200.

### Campaign 10 Evacuation Order 6 September 2020 3:33 PM (PT)

Selected Contacts	55
Successfully Reached	43
<ul> <li>Percentage</li> </ul>	78%
Accessible Contacts	2
Successfully Reached	2
Percentage	100%



#### **Audio Text:**

This is the San Diego County Sheriff's Department with an emergency evacuation message on 9/6/2020 at 3:20pm. There is a wildfire in the area of Lyons Valley Rd east to Barrett Lake. Emergency responders are addressing the situation. An evacuation order has been issued for your area. An evacuation order means that persons in the affected area need to evacuate to a safe location to ensure their safety. All residents can evacuate to Steele Canyon High School or Joan MacQueen Middle School. If you need emergency assistance in evacuation, call 9-1-1. If you need additional information, visit www.sdcountyemergency.com or call the San Diego Sheriff's Department non-emergency line at 858-565-5200.

#### SMS Text:

SD Sheriff is issuing an evacuation order in the area of Lyons Valley Rd east toward Barrett Lake due to wildfire, evacuate to Steele Canyon High School or Joan MacQueen Middle School, more info at alertsd.org.

#### **Email Text:**

EVACUATION ORDER FROM THE SAN DIEGO SHERIFF'S DEPARTMENT:

This is the San Diego County Sheriff's Department with an emergency evacuation message on 9/6/2020 at 3:20pm. There is a wildfire in the area of Lyons Valley Rd east to Barrett Lake. Emergency responders are addressing the situation.

An evacuation order has been issued for your area. An evacuation order means that persons in the affected area need to evacuate to a safe location to ensure their safety. All residents can evacuate to Steele Canyon High School or Joan MacQueen Middle School. If you need emergency assistance in evacuation, call 9-1-1. If you need additional information, visit <a href="https://www.sdcountyemergency.com">www.sdcountyemergency.com</a> or call the San Diego Sheriff's Department non-emergency line at 858-565-5200.

### Campaign 11 Evacuation Warning 6 September 2020 4:26 PM (PT)

Selected Contacts	2,820
Successfully Reached	2,141
Percentage	75%
Accessible Contacts	45
Successfully Reached	43
Percentage	95%



#### **Audio Text:**

This is the San Diego County Sheriff's Department with an emergency evacuation message on 09/06/20 at 4:20pm. There is a fire in the area of Lyons Valley Rd and Barrett Lake. Emergency responders are currently addressing the situation. An evacuation warning has been issued for your area. An evacuation warning means that evacuations are currently voluntary, however everyone should be prepared to evacuate if an evacuation order is issued. Residents who choose to evacuate can go to Steele Canyon High School or Joann McQueen Middle School. If you need emergency assistance with evacuation, call 9-1-1. If you need additional information, visit <a href="https://www.sdcountyemergency.com">www.sdcountyemergency.com</a> or call the San Diego Sheriff's Department non-emergency line at 858-565-5200.

#### SMS Text:

SD Sheriff is issuing an evacuation warning for your area due to a fast moving wildfire near Lyons Valley Rd east toward Barrett Lake, evacuation shelters are at Joan MacQueen Middle School and Steele Canyon High School, more info at alertsd.org

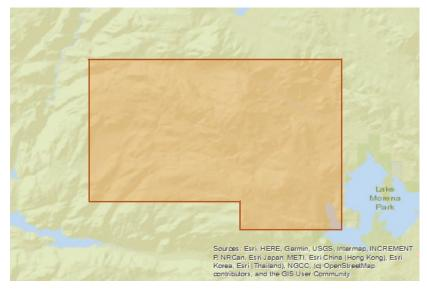
#### **Email Text:**

EVACUATION WARNING FROM THE SAN DIEGO SHERIFF'S DEPARTMENT:

This is the San Diego County Sheriff's Department with an emergency evacuation message on 09/06/20 at 4:20pm. There is a fire in the area of Lyons Valley Rd and Barrett Lake. Emergency responders are currently addressing the situation. An evacuation warning has been issued for your area. An evacuation warning means that evacuations are currently voluntary, however everyone should be prepared to evacuate if an evacuation order is issued. Residents who choose to evacuate can go to Steele Canyon High School or Joann McQueen Middle School. If you need emergency assistance with evacuation, call 9-1-1. If you need additional information, visit <a href="https://www.sdcountyemergency.com">www.sdcountyemergency.com</a> or call the San Diego Sheriff's Department non-emergency line at 858-565-5200.

### Campaign 12 Evacuation Order 7 September 2020 10:42 AM (PT)

Selected Contacts	9
Successfully Reached	9
Percentage	100%
Accessible Contacts	0
Successfully Reached	0
Percentage	NA



#### **Audio Text:**

This is the San Diego County Sheriff's Department with an emergency evacuation message on 09/07/20 at 10:30 am. There is a fire in your area. Emergency responders are addressing the situation. An evacuation order has been issued for your area. An evacuation order means that persons in the affected area need to evacuate to a safe location to ensure their safety. All residents can evacuate to Steele Canyon High School or Joann McQueen Middle School. If you need emergency assistance in evacuation, call 9-1-1. If you need additional information, visit <a href="https://www.sdcountyemergency.com">www.sdcountyemergency.com</a> or call the San Diego Sheriff's Department non-emergency line at 858-565-5200.

#### SMS Text:

SD Sheriff's is issuing an evacuation order in your area due to a fire, Evacuation centers are Steele Canyon High School and Joann McQueen Middle School, www.sdcountyemergency.com for more information

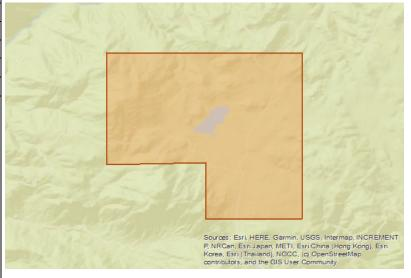
#### **Email Text:**

This is the San Diego County Sheriff's Department with an emergency evacuation message on 09/07/20 at 10:30 am. There is a fire in your area. Emergency responders are addressing the situation.

An evacuation order has been issued for your area. An evacuation order means that persons in the affected area need to evacuate to a safe location to ensure their safety. All residents can evacuate to Steele Canyon High School or Joann McQueen Middle School. If you need emergency assistance in evacuation, call 9-1-1. If you need additional information, visit www.sdcountyemergency.com or call the San Diego Sheriff's Department non-emergency line at 858-565-5200.

### Campaign 13 Evacuation Order 7 September 2020 2:42 PM (PT)

Selected Contacts	17
Successfully Reached	13
<ul> <li>Percentage</li> </ul>	76%
Accessible Contacts	0
Successfully Reached	0
Percentage	NA



#### **Audio Text:**

This is the San Diego County Sheriff's Department with an emergency evacuation message on Sept 7th, 2020 at 2:40 pm. There is a wildland fire approaching the Madera Ranch area. Emergency responders are addressing the situation. An evacuation order has been issued for your area. An evacuation order means that persons in the affected area need to evacuate to a safe location to ensure their safety. All residents can evacuate to Steele Canyon HS or Joan MacQueen Middle School. If you need emergency assistance in evacuation, call 9-1-1. If you need additional information, visit <a href="https://www.sdcountyemergency.com">www.sdcountyemergency.com</a> or call the San Diego Sheriff's Department non-emergency line at 858-565-5200.

#### SMS Text:

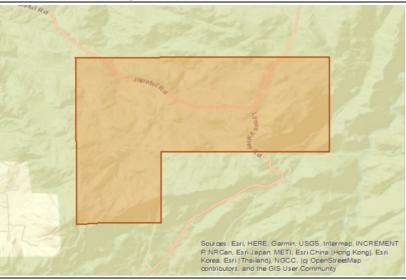
SD Sheriff's is issuing an evacuation order in the area of Madera Ranch due to a wildland fire., Evacuation locations are Steele Canyon High School and Joan MacQueen Middle School. For emergency assistance call 9-1-1.

#### **Email Text:**

This is the San Diego County Sheriff's Department with an emergency evacuation message on Sept 7th, 2020 at 2:40pm. There is a wildland fire approaching the Madera Ranch area. Emergency responders are addressing the situation. An evacuation order has been issued for your area. An evacuation order means that persons in the affected area need to evacuate to a safe location to ensure their safety. All residents can evacuate to Steele Canyon HS or Joan MacQueen Middle School. If you need emergency assistance in evacuation, call 9-1-1. If you need additional information, visit <a href="www.sdcountyemergency.com">www.sdcountyemergency.com</a> or call the San Diego Sheriff's Department non-emergency line at 858-565-5200.

#### Valley Fire Wireless Emergency Alerts - San Diego County Sheriff's Department

## WEA 1 Shelter-In-Place 5 September 2020 3:42 PM (PT)



#### **Message Sent:**

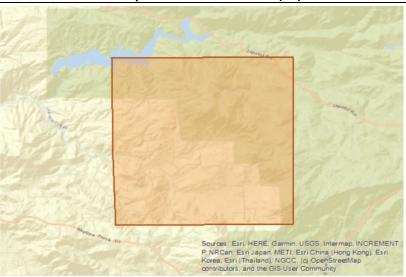
#### **CMAM**

SDSheriff: Fire near Carveacre Rd, shelter in place, call 9-1-1 if in immediate danger

#### **CMAM Long Text**

SDSheriff: There is a fire near Carevacre Rd/Japatul Rd in the Alpine area. If you live in the area and you are unable to evacuate due to the fire blocking the road you should shelter in place. If you are in immediate danger call 9-1-1. Evacuation points are Joan McQueen Middle School and Steele Canyon High School; more at alertsd.org

#### WEA 2 Shelter-In-Place 5 September 2020 4:36 PM (PT)



#### **Message Sent:**

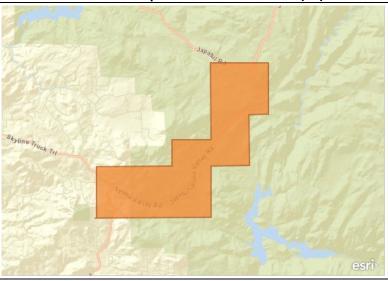
#### **CMAM**

SDSheriff: Fire near Carveacre Rd, shelter in place, call 9-1-1 if in immediate danger

#### **CMAM Long Text**

SDSheriff: There is a fire near Carevacre Rd/Japatul Rd in the Alpine area. If you live in the area and you are unable to evacuate due to the fire blocking the road you should shelter in place. If you are in immediate danger call 9-1-1. Evacuation points are Joan McQueen Middle School and Steele Canyon High School; more at alertsd.org

## WEA 3 Evacuation Order 6 September 2020 12:37 PM (PT)



#### Message Sent:

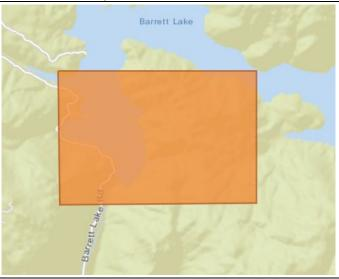
#### **CMAM**

SDSheriff: Evac order issued Lyons Valley Rd/Japatul Rd to Honey Springs Rd due to a fire

#### **CMAM Long Text**

SDSheriff: Evacuation order issued Lyons Valley Rd from Japatul Rd to Honey Springs Rd due to a fire. Evacuation shelter is Steele Canyon High School. Go to <a href="https://www.sdcountyemergency.com">www.sdcountyemergency.com</a> for more information.

## WEA 4 Evacuation Order 6 September 2020 2:03 PM (PT)



#### Message Sent:

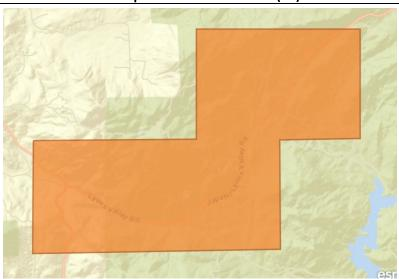
#### **CMAM**

SDSheriff: Evac order issued for Barrett Lake area, safest route south to 94, alertsd.org

#### **CMAM Long Text**

SDSheriff: Evacuation order issued for Barrett Lake are, safest route is travel south toward 94, if you need emergency assistance with evacuating call 9-1-1, for more info visit alertsd.org

## WEA 5 Evacuation Order 6 September 2020 3:13 PM (PT)



#### Message Sent:

#### **CMAM**

SDSheriff: Evac order for Lyons Vly to Barrett Lake & Barber Mtn to Horsethief, alertsd.org

#### **CMAM Long Text**

SDSheriff: Evacuation order for Lyons Valley to Barrett Lake & Barber Mtn north to Horsethief, evacuation shelters at Steele Canyon High School and Joan MacQueen Middle School, call 9-1-1 if you need emergency assistance with evacuation, more at alertsd.org

## WEA 6 Evacuation Order 7 September 2020 11:03 AM (PT)

#### No Map - WEA Cancelled

#### Message Sent:

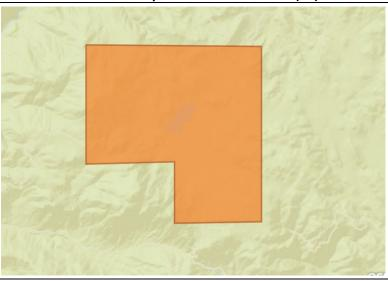
**CMAM** 

SDSheriff: Evacuation order issued for the Corral Canyon/Bobcat Meadows area

#### **CMAM Long Text**

SDSheriff: Evacuation order for the Corral Canyon/Bobcat Meadows area. Evacuation centers are Steele Canyon High School and Joann McQueen Middle School. <a href="https://www.sdcountyemergency.com">www.sdcountyemergency.com</a> for more information.

## WEA 7 Evacuation Order 7 September 2020 2:31 PM (PT)



#### **Message Sent:**

#### **CMAM**

SDSheriff: Evacuation order issued for the Madera Ranch Area. For more info alertsd.org

#### **CMAM Long Text**

SDSheriff: Evacuation order issued for the Madera Ranch area. Evacuation centers are Steele Canyon High School and Joann McQueen Middle School. For more information visit <a href="https://www.sdcountyemergency.com">www.sdcountyemergency.com</a>

#### Valley Fire Wireless Emergency Alerts – County OES

### WEA 1 Update to Red Flag Warning 8 September 2020 6:36 PM (PT)



#### **Message Sent:**

#### **CMAM**

OES-High Fire Risk 45MPH winds overnight-be prepared to evacuate if needed, alertsd.org

#### **CMAM Long Text**

San Diego County Office of Emergency Services. A Red Flag Warning is in effect until 8pm Wednesday 9-9-20 with anticipated winds reaching 45 MPH overnight in the mountains and valleys. Any fires that develop will spread rapidly with extreme fire behavior, threatening life and property. Be prepared to evacuate if needed. More information at <a href="https://www.alertsd.org">www.alertsd.org</a>

### APPENDIX C: PROCLAMATION OF EXISTENCE OF A COUNTY-WIDE LOCAL EMERGENCY

# PROCLAMATION OF EXISTENCE OF A LOCAL EMERGENCY (COUNTY OF SAN DIEGO) AND REQUEST TO THE GOVERNOR OF THE STATE OF CALIFORNIA TO PROCLAIM A STATE OF EMERGENCY AND TAKE OTHER SPECIFIED ACTIONS

#### RECITALS

- R1. The California Emergency Services Act, including but not limited to Government Code section 8630 and the County of San Diego Emergency Services Organization Ordinance (Code of Regulatory Ordinances, sections 31.101 et seq.) empower the Director of the County Office of Emergency Services in the absence of the Chief Administrative Officer/Director of Emergency Services to proclaim the existence or threatened existence of a local emergency when said County is affected or likely to be affected by a public calamity and the Board of Supervisors is not in session; and
- R2. The Director of the County Office of Emergency Services does hereby find that on September 6, 2020, conditions of extreme peril to the safety of persons and property have arisen within San Diego County, as a result of the Valley Fire that began South of Alpine at approximately 2:20 PM on September 5, 2020, causing widespread evacuations, threatening critical infrastructure, and destroying multiple structures and residences.
- R3. The Board of Supervisors of the County of San Diego is not in session and cannot immediately be called into session; and
- R4. The Director of the County Office of Emergency Services finds that these emergency conditions are beyond the control of local resources, services, personnel, equipment and facilities; and
- R5. The Director of the County Office of Emergency Services finds that these emergency conditions will require additional resources, services, personnel, equipment, facilities and funding as follows (The following list does not necessarily reflect the total or final extent of the assistance that may be required. Additional assistance may be requested as the emergency evolves): logistical and personnel assistance with firefighting; aerial support; evacuation operations; shelters; Emergency Managers Mutual Aid; Local Assistance Centers; debris removal that poses immediate threat to public health and safety; and smoke damage.
- **R6.** This Proclamation of Local Emergency will be ratified by the Board of Supervisors pursuant to law.

Page 1 of 3

County of San Diego - 09/06/2020

#### PROCLAMATIONS AND ORDERS

NOW, THEREFORE, IT IS HEREBY PROCLAIMED AND ORDERED by the Director of the County Office of Emergency Services as follows:

- That a local emergency exists throughout San Diego County pursuant to Government Code section 8630 and as defined by Government Code section 8558 and shall be deemed to continue to exist subject to ratification, review and termination by the Board of Supervisors pursuant to Government Code section 8630.
- 2. That during the existence of said local emergency the powers, functions, and duties of the emergency organization of this county shall be those prescribed by State law including but not limited to Government Code section 8634, County ordinances and resolutions, and the current Emergency Services Agreement and Operational Area Emergency Plan.
- 3. That a copy of this Proclamation be forwarded to the Director of the California Governor's Office of Emergency Services ("Director Cal OES") requesting that Director Cal OES find this Proclamation acceptable in accordance with State law and forward this Proclamation to the Governor of the State of California for consideration and action on San Diego County's requests that:
  - 3.1 The Governor of California proclaim a State of Emergency in San Diego County.
  - 3.2 The Governor suspend those statutes, regulations, rules and orders that may hinder response and recovery efforts.
  - 3.3 The Governor order that recovery assistance be made available to San Diego County under the California Disaster Assistance Act.
  - 3.4 The Governor order that the State expedite access to Federal resources and any other appropriate federal disaster relief programs for San Diego County.
- 4. The Director of the County Office of Emergency Services shall continue to assess the local emergency and, as emergency response and recovery efforts warrant, send to Director Cal OES any additional requests that the Governor suspend further statutes, rules and regulations pursuant to Gov Code sec 8571, and that State and Federal assistance be provided to San Diego County.
- 5. Helen Robbins-Meyer, Chief Administrative Officer, or her representative is hereby designated as the authorized representative of the County of San Diego for the purpose of receipt, processing, and coordination of all inquiries and requirements necessary to obtain available state and federal assistance.

Page 2 of 3

County of San Diego - 09/06/2020

#### COUNTY OF SAN DIEGO

Date/Time:

September 6, 2020 / 5:00 p.m.

.

Jeff Toney, Director of the County Office of

**Emergency Services** 

Page 3 of 3

County of San Diego - 09/06/2020